

## South Gloucestershire Landscape Character Assessment

Annex II: Strategic Viewpoints

## **South Gloucestershire Council**

**Final Draft Report for Adoption Chapter 33** 

Prepared by LUC September 2024



Version	Status	Prepared	Checked	Approved	Date
1	Draft Method and Pilot	E White L Jewitt	K Davies	K Davies	03.04.2023
2	Draft Report	L Jewitt V Kakar	E White	K Davies	16.05.2023
3	Draft Report	E White L Jewitt	E White	K Davies	14.07.2023
4	Final Draft	E White L Jewitt	E White	K Davies	01.11.2023
5	Final Draft (updated following New Local Plan Phase 3 consultation)	L Jewitt	E White	K Davies	12.06.2024
6	Final Draft Report for Adoption	L Jewitt	E White	K Davies	11.09.2024











#### **Land Use Consultants Limited**

Registered in England. Registered number 2549296. Registered office: 250 Waterloo Road, London SE1 8RD. Printed on 100% recycled paper

South Gloucestershire Landscape Character Assessment

## **Contents**

Chapter 33 Strategic Viewpoint 30: Flax Pits Pond, Hicks Common Road	247
Characteristics	252
Summary	254

## **Chapter 33**

# Strategic Viewpoint 30: Flax Pits Pond, Hicks Common Road

Figure 33.1: Location of Strategic Viewpoint 30 and landscape character context

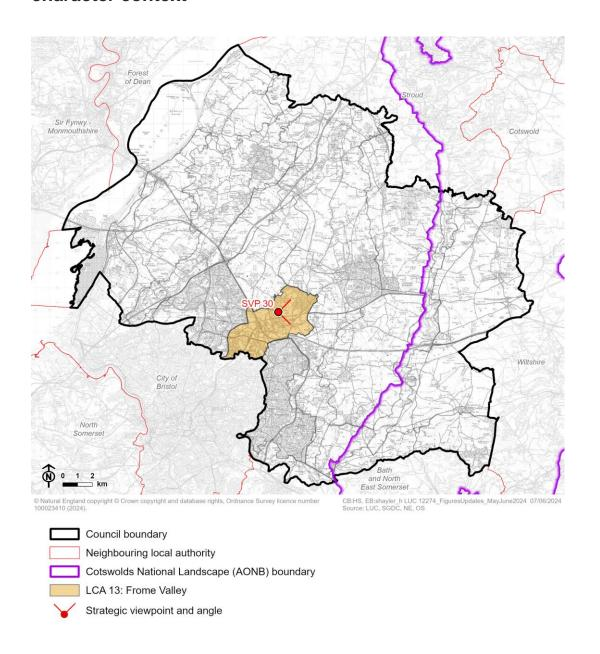
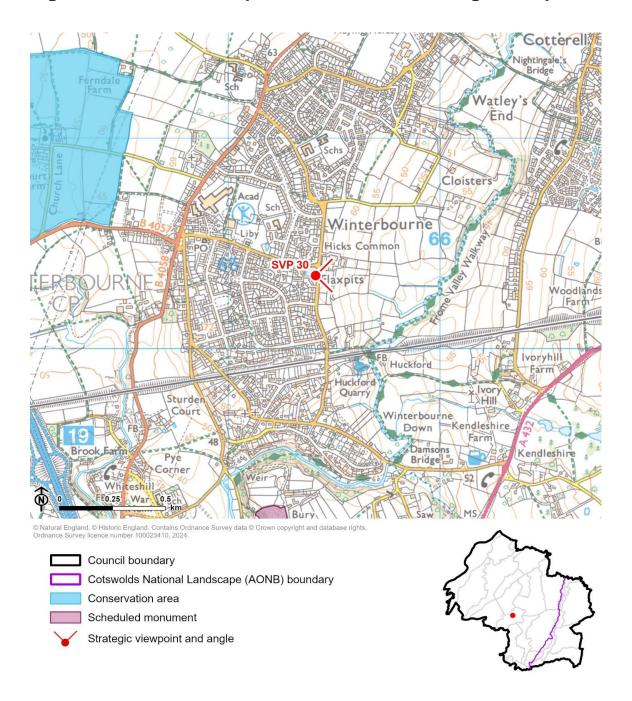


Figure 33.2: Detailed map of the location of Strategic Viewpoint 30



## **Viewpoint Information**

Grid reference: ST 65417 80347

View location: Flax Pits Pond, Hicks Common Road, Winterbourne.

View direction: View east and south-east across LCA 13: Frome Valley.

Relationship with Visually Important Hillside (VIH): The viewpoint is not located along any VIH, however it is located at the top of the North of Huckford Viaduct Local Hillside (LH). There are also long distance views towards the Cotswold Scarp VIH on the skyline to the east.

**Experienced by:** Residents and pedestrians walking along Hicks Common Road, visitors to Flax Pits Pond, and transient views for motorists and cyclists travelling along Hicks Common Road.

Figure 33.3: View Composition of Strategic Viewpoint 30



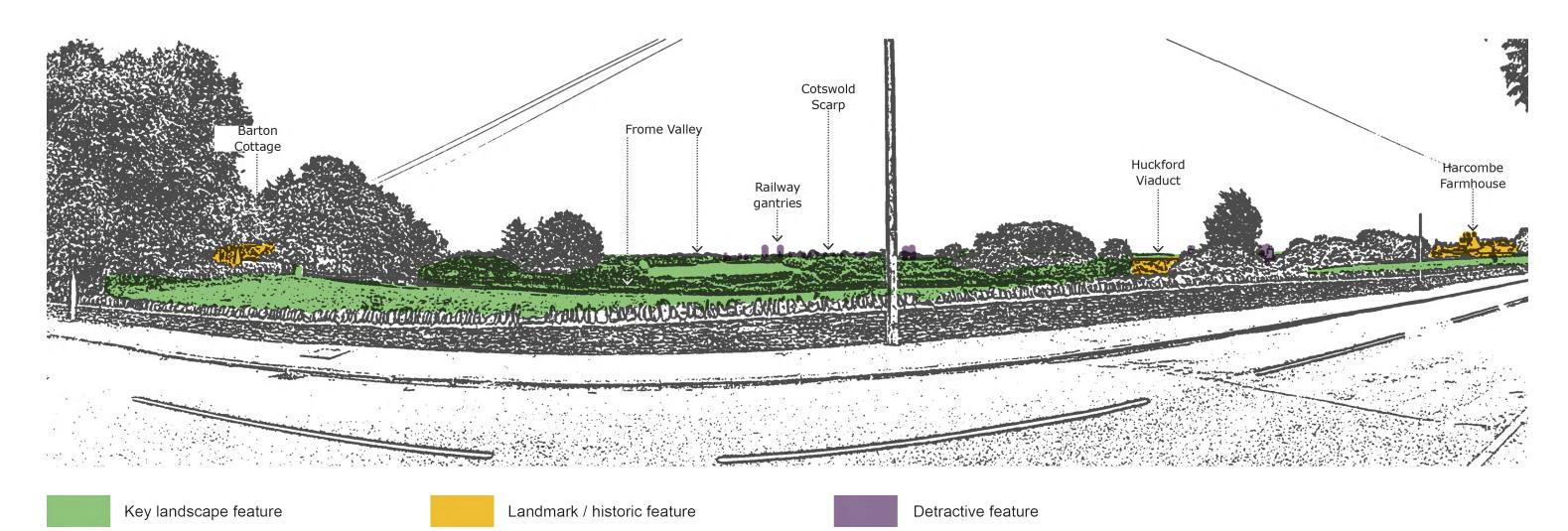


Figure 33.4: Full Panoramic Photograph of Strategic Viewpoint 30



Strategic Viewpoint 30: Flax Pits Pond, Hicks Common Road



Strategic Viewpoint 30 (continued)

### **Characteristics**

## Popularity, access and facilities

- The viewpoint location is marked on Google Maps as 'Winterbourne Duck Pond' and is likely to attract visitors as a result.
- The viewpoint is noted in LCA 13: Frome Valley description in the SGC Landscape Character Assessment SPD, which states "with views overlooking the Frome Valley, this area has a distinct rural character."
- The viewpoint is publicly accessible, located on the pavement adjacent to Flax Pits Pond, a locally important green space on Hicks Common Road, Winterbourne.
- Benches, bins, and bicycle stands are provided at Flax Pits Pond primarily for visitors to the pond, but also facilitates enjoyment of the view.

## Relationship with the Cotswold National Landscape

- The viewpoint is not located within the CNL but provides distant glimpsed views to the Cotswold Scarp on the skyline to the east.
- Views of the Cotswold Scarp are considered to be a special quality of the designated landscape, as set out in the CNL Management Plan.

## Quality, value and features of the view

- An elevated viewpoint that provides broad (180°) views east across the Frome Valley and enables appreciation of its landscape character, with clear expression of the characteristic valley landform and the pattern of rectilinear pastoral fields interspersed with hedgerows, hedgerow trees, and small woodlands.
- The Cotswold Scarp can be seen in glimpsed views on the skyline to the east but is a relatively minor element of the view, with the landscape of the Frome Valley being the main focus.

#### Chapter 33 Strategic Viewpoint 30: Flax Pits Pond, Hicks Common Road

- The Huckford Viaduct (located 0.7km to the south-east) forms a local landmark and is a key feature within the view.
- Two Grade II listed buildings, Barton Cottage (located 0.1km to the north) and Harcombe Farmhouse (located 0.3km to the south), contribute to the traditional, rural character of the view.
- Pylons and railway gantries visible on the skyline slightly detract from the overall composition of the view.

## **Summary**

The Flax Pits Pond, Hicks Common Road viewpoint is categorised as a SVP as it meets most of the criteria to some extent. It is a popular and well known viewpoint, located on a public road adjacent to Flax Pits Pond, a popular local green space. Benches, bins and bicycle stands are provided to facilitate enjoyment of the landscape. It provides a panoramic view across the rural Frome Valley landscape, enabling appreciation of the valley landform with a clear expression of the characteristic pattern of pastoral fields interspersed with hedgerows, hedgerow trees, and small woodlands. Although the Cotswold escarpment is visible in long distance views, it forms a relatively minor element in the overall view and is less important than the principal feature of the Frome Valley. The view takes in the local landmark of the Huckford Viaduct, an important feature of the landscape, as well as Barton Cottage and Harcombe Farmhouse listed buildings which contribute to the traditional, rural character of the view.

#### Report produced by LUC

## Report produced by LUC

#### **Bristol**

12th Floor, Colston Tower, Colston Street, Bristol BS1 4XE 0117 929 1997 bristol@landuse.co.uk

#### **Cardiff**

16A, 15th Floor, Brunel House, 2 Fitzalan Rd, Cardiff CF24 0EB 0292 032 9006 cardiff@landuse.co.uk

#### **Edinburgh**

Atholl Exchange, 6 Canning Street, Edinburgh EH3 8EG 0131 202 1616 edinburgh@landuse.co.uk

#### **Glasgow**

37 Otago Street, Glasgow G12 8JJ 0141 334 9595 glasgow@landuse.co.uk

#### London

250 Waterloo Road, London SE1 8RD 020 7383 5784 london@landuse.co.uk

#### **Manchester**

6th Floor, 55 King Street, Manchester M2 4LQ 0161 537 5960 manchester@landuse.co.uk

#### landuse.co.uk

Landscape Design / Strategic Planning & Assessment

Development Planning / Urban Design & Masterplanning

Environmental Impact Assessment / Landscape Planning & Assessment

Landscape Management / Ecology / Historic Environment / GIS & Visualisation